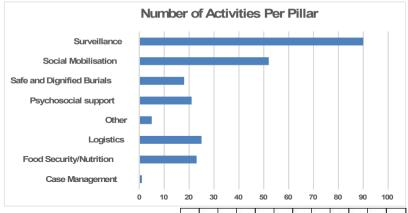
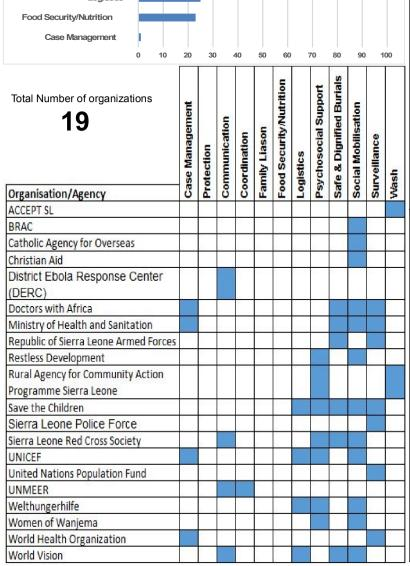
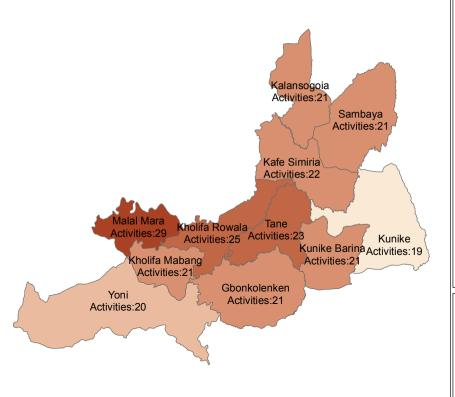


# Sierra Leone: Tonkolili Districts - Who Does What Where









## Legend

#### **Activities Per Chiefdom**

19

21 - 22

23 - 25

26 - 29

#### Sources

Borders: UNMEER Data: DERC

### **Map Information**

Document: Tonkolili 3W\_01 Realized by: UNMEER IMO Date: 10/04/2015 Print Format: A4

1 cm = 13 km



The boundaries and names shown and the designations used on this map do not imply official endorsement or acceptance by the United Nations